
meta-dology.

Developers, Architects, Construction firms and Buyers are expected to make the biggest financial decision of their lives with these 4 pieces of paper:










PROPERTY BROCHURE


SITE MAP

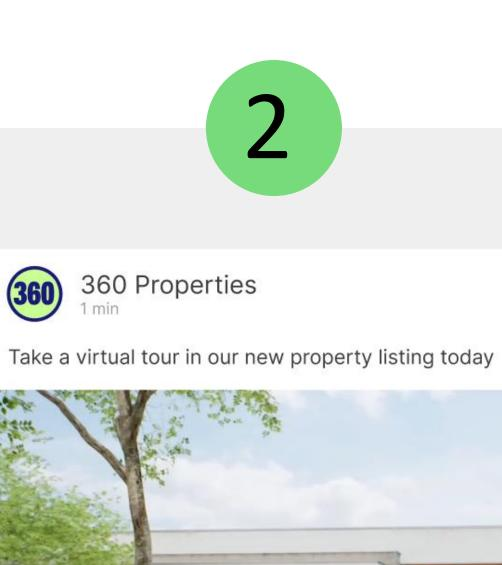
ARCHITECTURAL PLANS

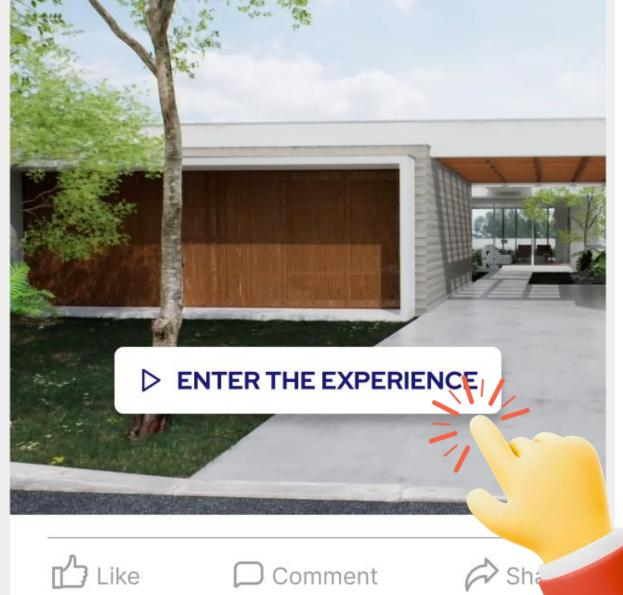
MOOD BOARD








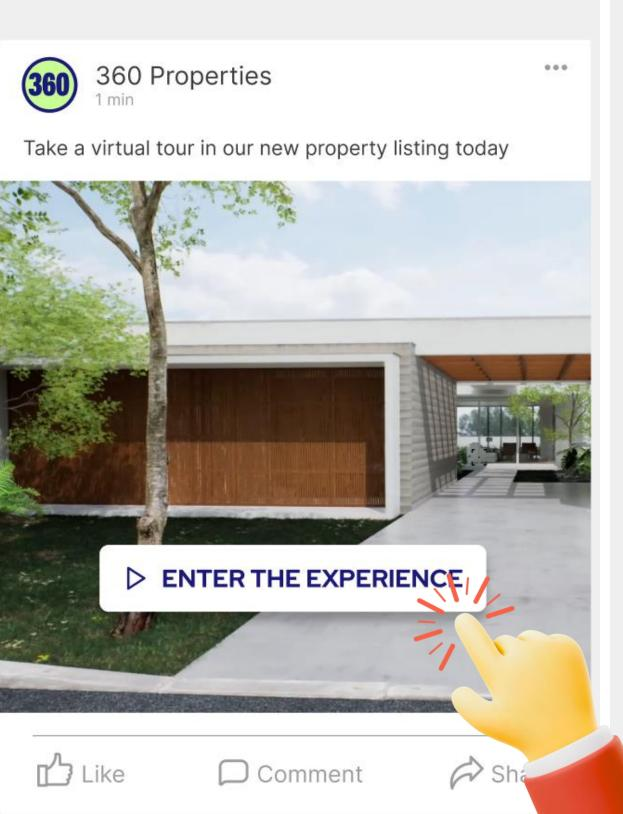












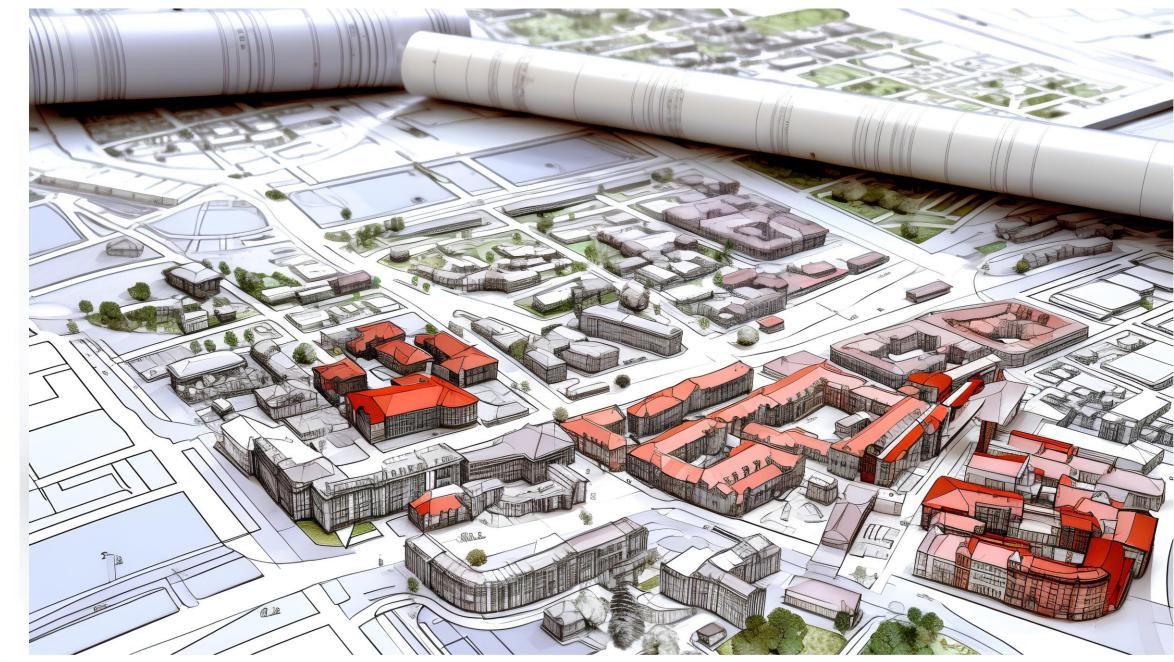






Instant access on any device





Enter the Age of

Al Scanning Tools + Drag & Drop Technology

Phase 1:

Vision Mapping & Interactive 3D Blueprint



Rapid Prototype: 3 Days



Sun Mapped to Exact Location



Real Views from Every Window



Explore your Building & Surrounding Area Contextualized to its Environment



Phase 2:

Stakeholder Alignment & Real-Time Cost Planning

Imagine planning sessions where every stakeholder — from developer to engineer — is looking at the same evolving model & has the ability to make adjustments in realtime






Phase 3:

Clarity for Construction

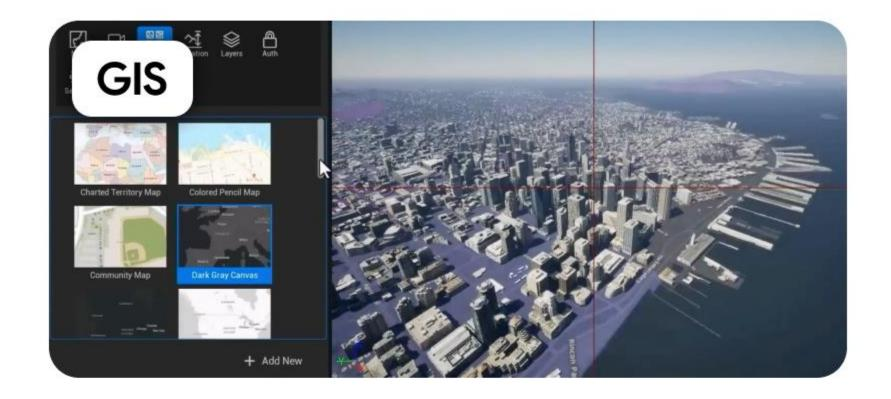
Peel away layers: Electrical conduit, water pipes, air vents

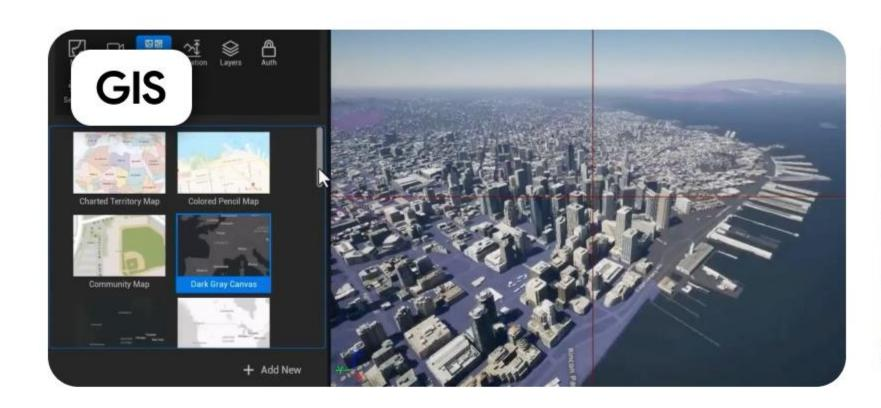
Overlay GIS data, Utility Grids, Demographic Data, Weather Simulations, Municipal Grids

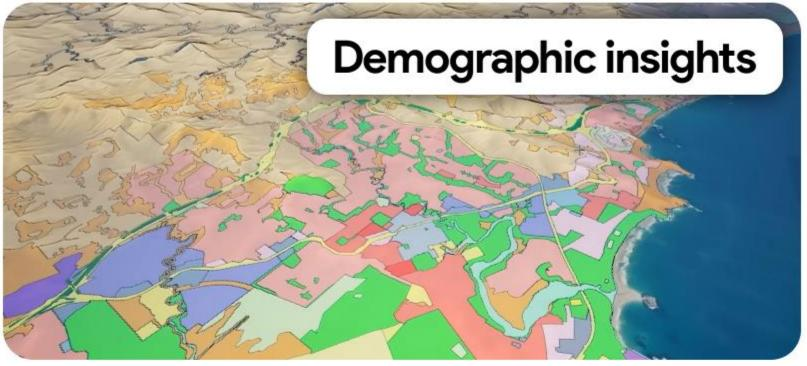
Design oversights are caught before they cost you. Budgets Become Accurate

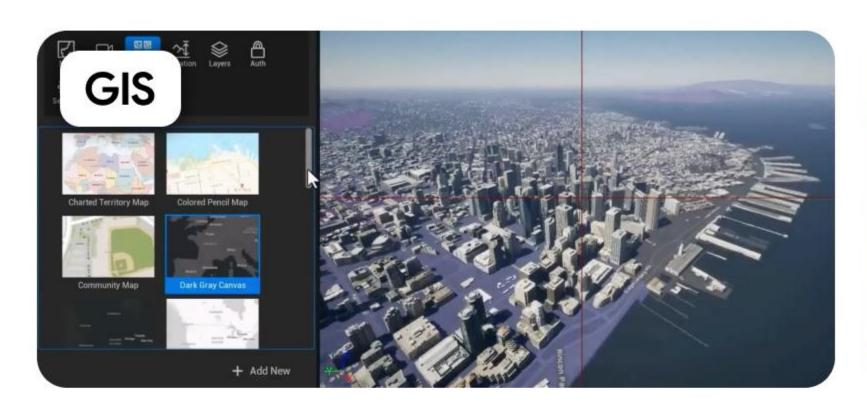


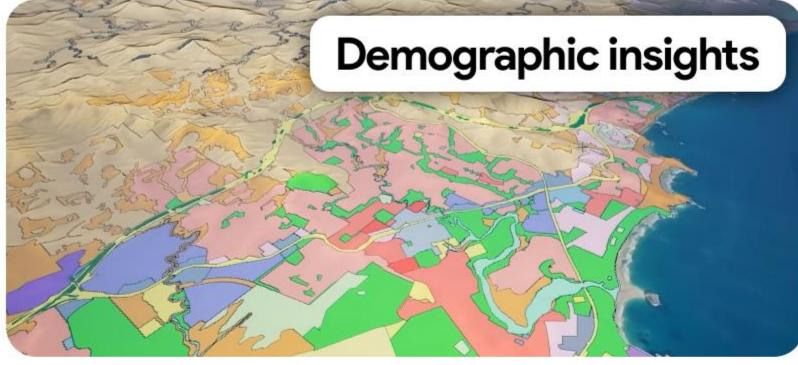
Phase 3:





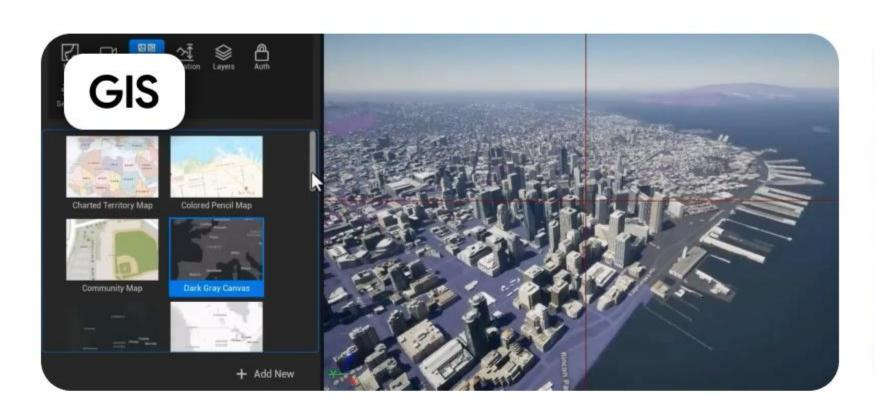


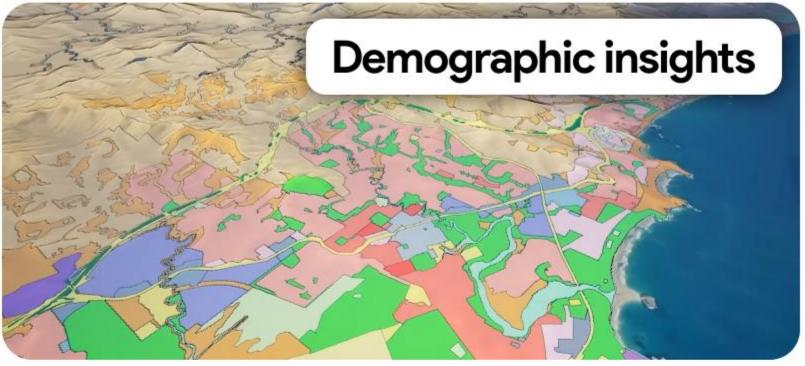






Phase 3:










Phase 3:





Phase 4:

PHASE 4

Go-to-Market Efficiency

Once a project is approved, Meta-dology seamlessly transitions from planning tool to activation platform—serving every stakeholder in the value chain.



For architects,

it becomes a presentationready model to articulate design intent with precision.

For construction professionals,

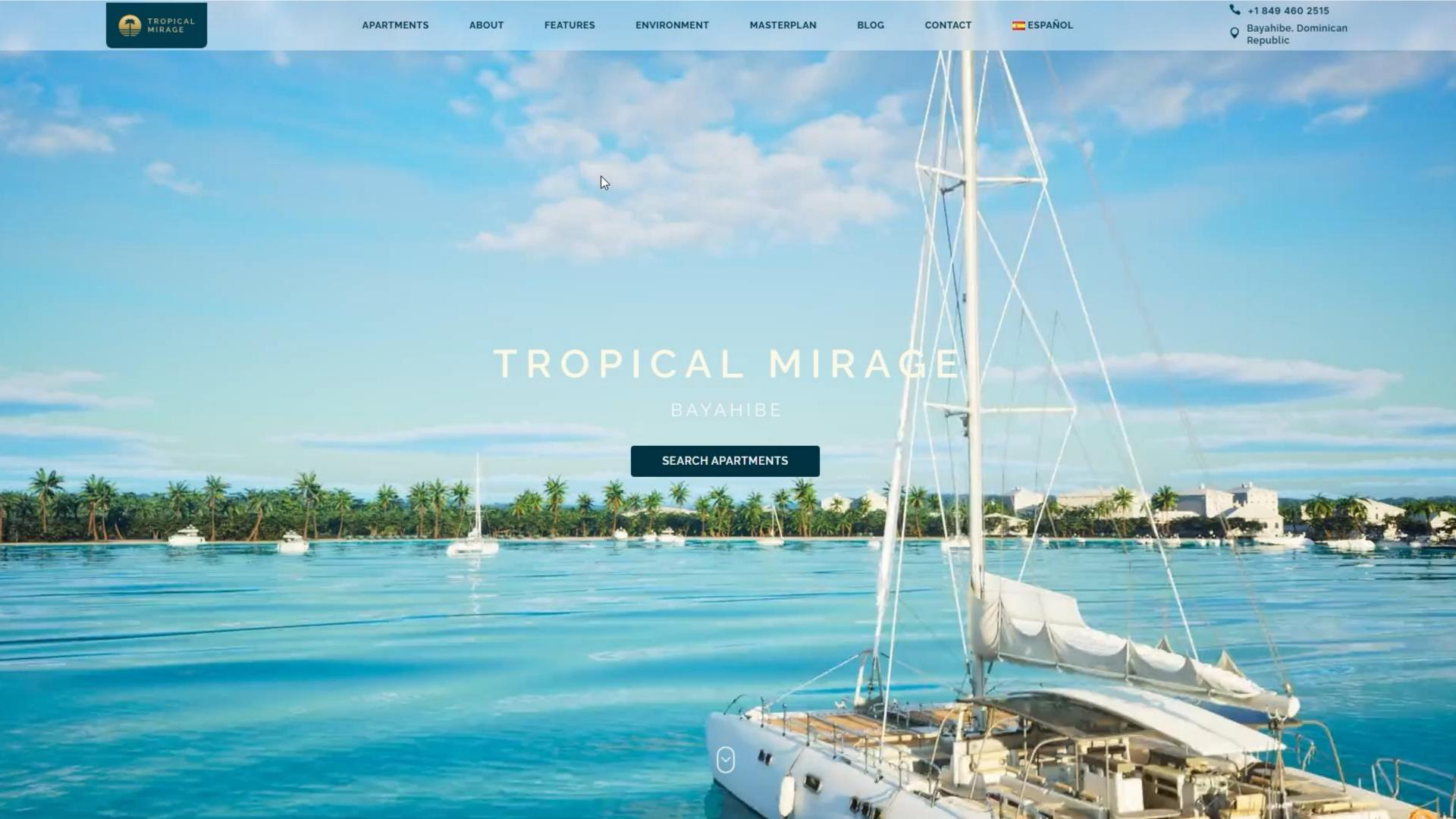
it provides a continuously updated visual reference reducing on-site confusion and aligning subcontractors.

For retail and commercial developers,

it creates immersive preleasing tools to engage investors and tenants early

For residential teams

it empowers buyers to explore and personalize their future homes with confidence







Aeheca Walkthrough

×

Controls |

Exit Application



So what just happened?

We accelerate the decision-making process at every phase... by providing visual clarity

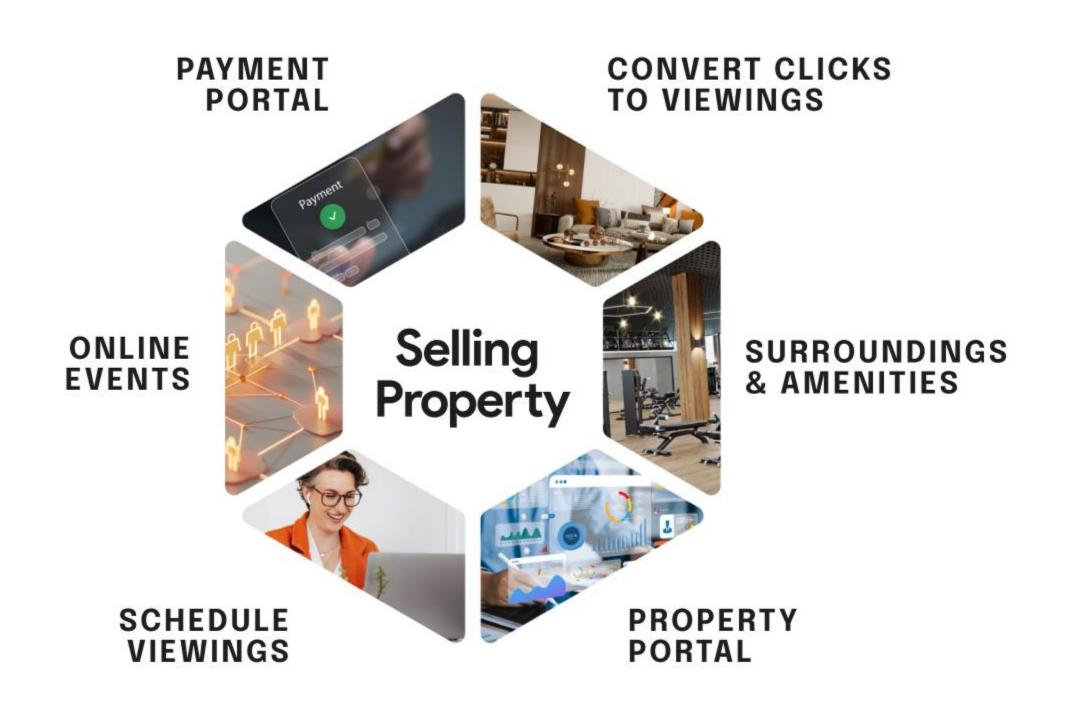
IMAGINE THE POSSIBILITIES FOR THE PROPERTY INDUSTRY





This is more than just a clickable render...

Meta-dology is a data ecosystem tracking every interaction, from stakeholders to buyers





South African Founded

Rapid Rollout Property Technology

Global Adoption in both Private & Government sectors

+100 agents rolled out in the last 6 months

Offices in Chicago, Miami, Texas & UK



Developer Benefits

Developer Benefits

START SELLING FROM IDEATION

FORECAST MATERIALS & PLANNING

UPSELLS & FINISHES

BETTER SUPPORT FROM BANKS

CONTRACTORS EXPERIENCE THE EXACT EXPECTED RESULT

SAVE ON 3D RENDERS

SAVE ON INTERIOR DESIGNERS PARTNERSHIPS WITH SUPPLIERS IMPROVED MARKETING ROL

INCREASED REACH WITH NO **GEOGRAPHIC LIMITATIONS**

EXPERIENCE LIGHT, TOPOGRAPHY, VIEWS

DATA & REPORTS: IN-DEPTH DATA ON A PER PERSON BASES We solve so many property challenges

WHO WE SERVE?

Developers	Real-Estate Agents
Finance Houses	Buyers
Architects	Construction





meta-dology.

Where the limit is a setting.

meta-dology.